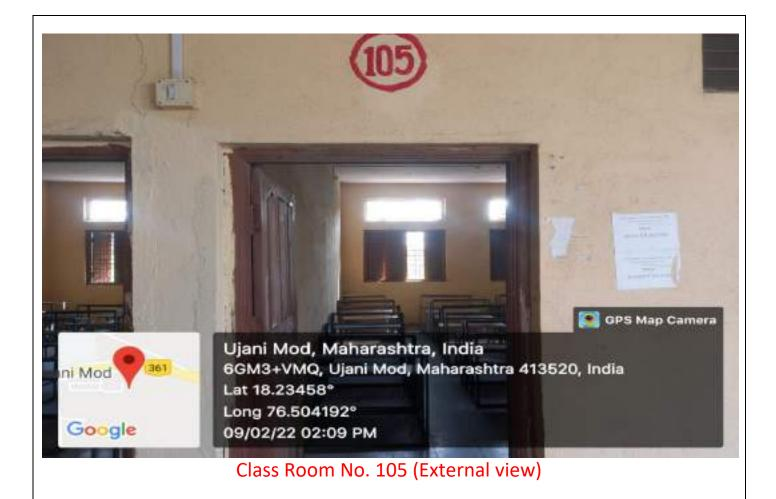
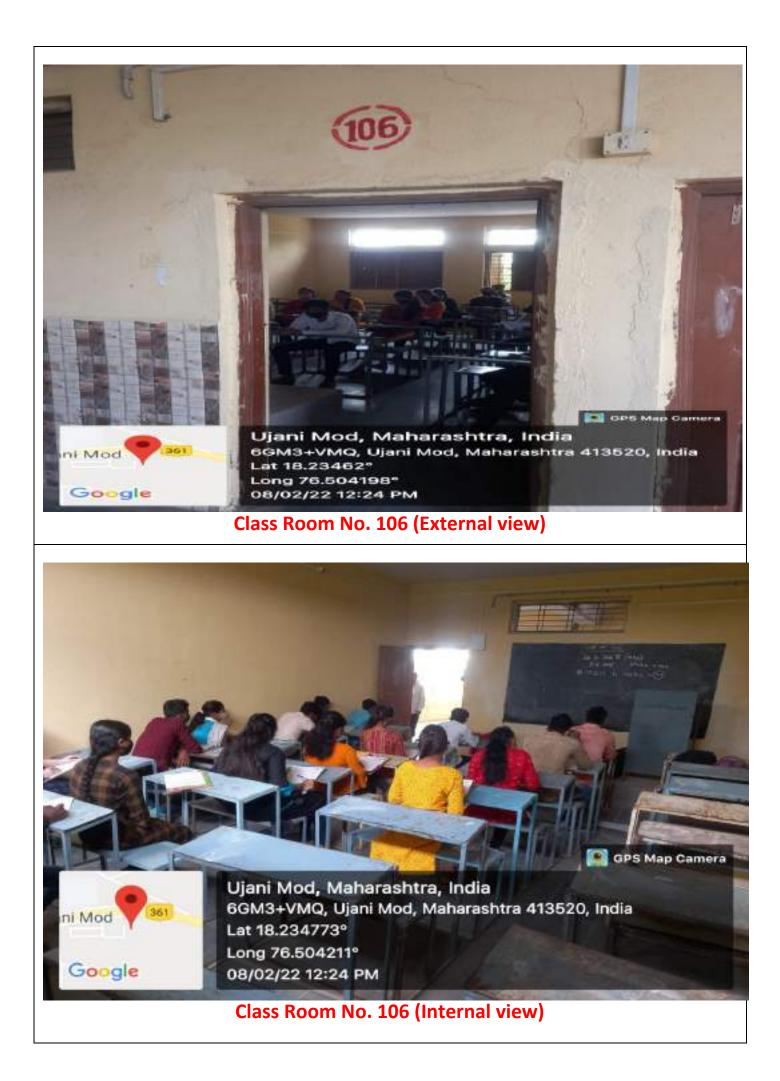
CRITERIA IV

4.1.3: Percentage of classrooms and seminar halls with ICTenabled facilities such as smart class, LMS, etc. (Data for the latest completed academic year)











Class Room No. 110 (External view)

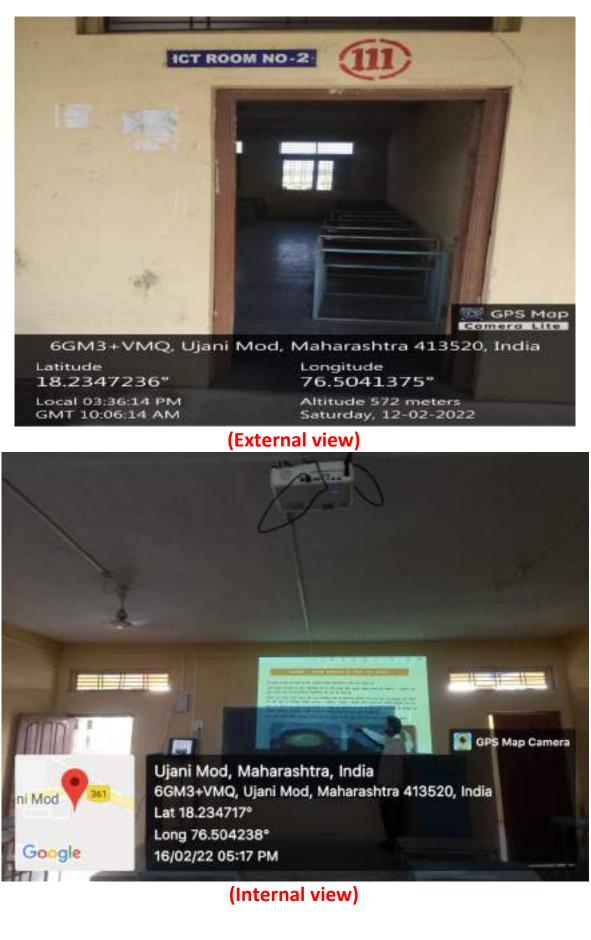


Latitude 18.234709°

Local 04:51:07 PM GMT 11:21:07 AM Longitude 76.5041963° Altitude 571.9 meters

Saturday, 12-02-2022







Class Room No. 112 (Internal view)

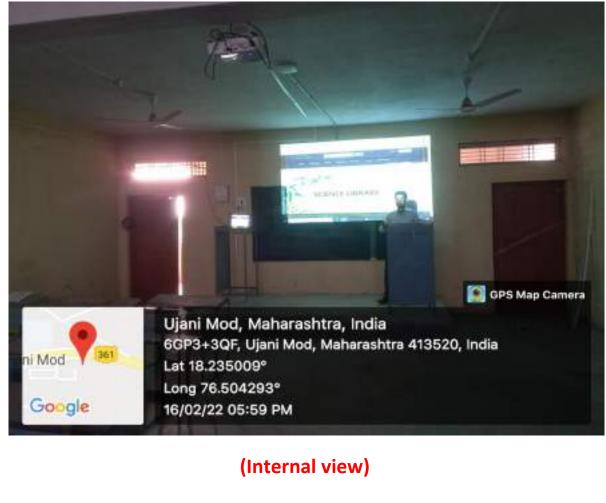





Class Room No. 113 (Internal view)

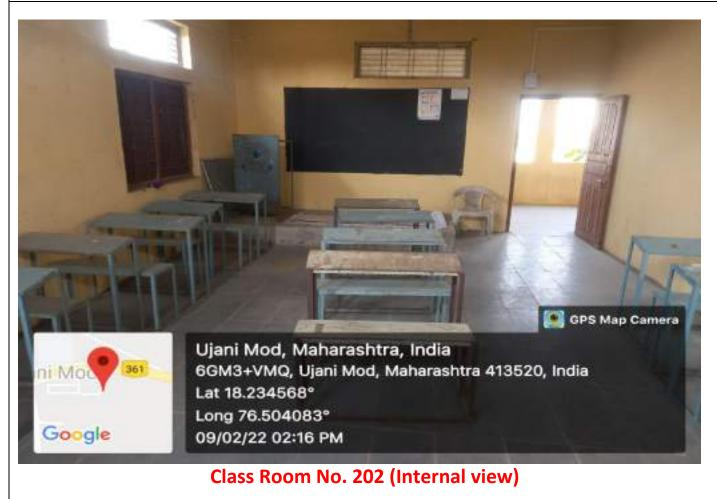


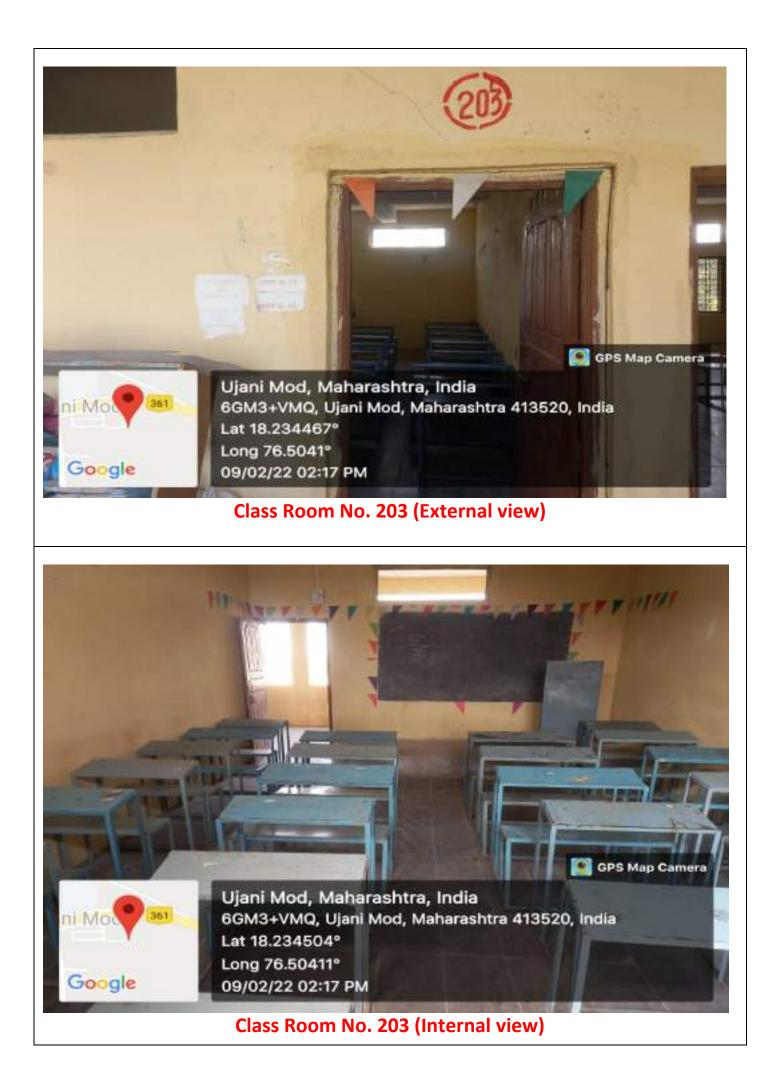
(External view)

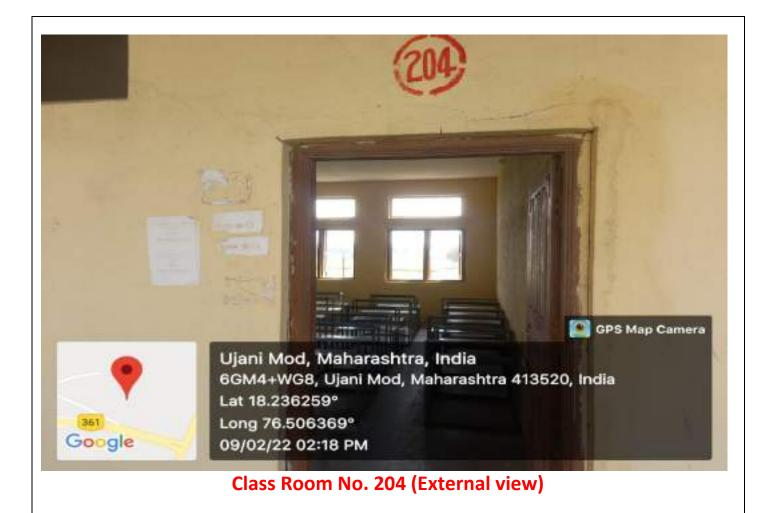




Class Room No. 202 (External view)









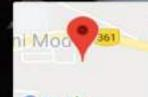


Class Room No. 205 (External view)





Class Room No. 206 (External view)

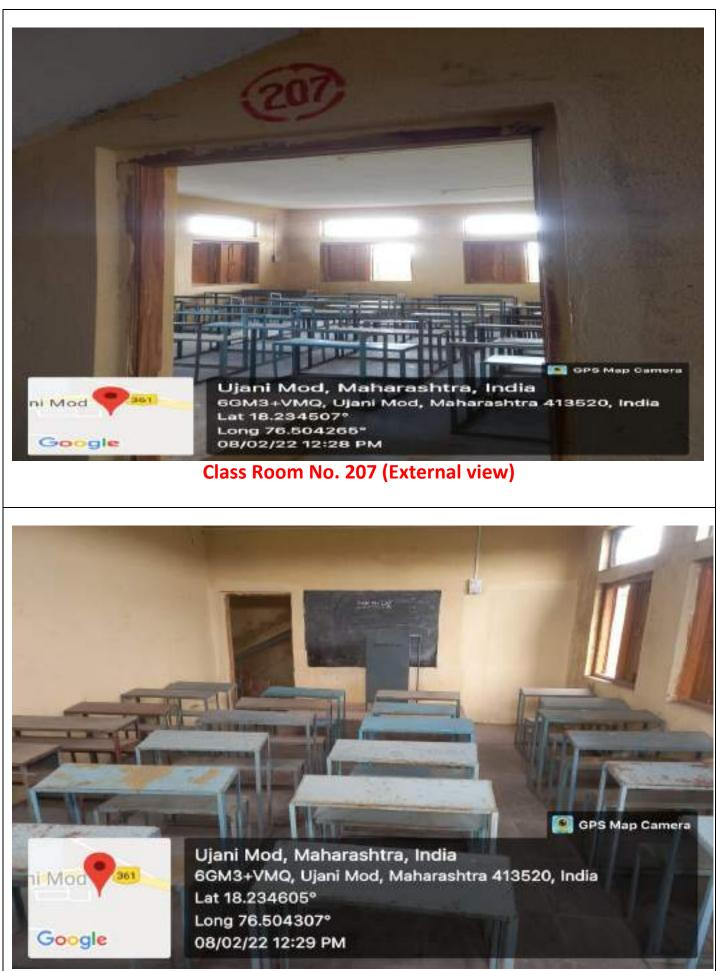


Google

Ujani Mod, Maharashtra, India 6GM3+VMQ, Ujani Mod, Maharashtra 413520, India Lat 18.234522° Long 76.504258° 08/02/22 12:31 PM

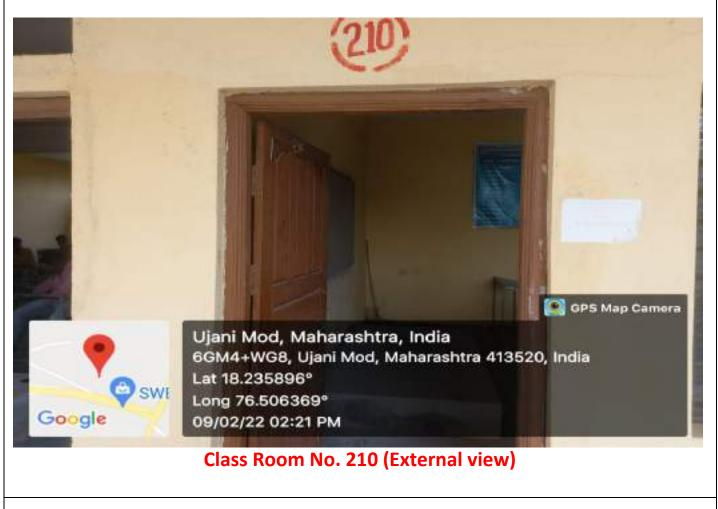
GPS Map Camera

Class Room No. 206 (Internal view)



Class Room No. 207 (Internal view)













Class Room No. 212 (Internal view)



SEMINAR HALL 214

WHEN ALL WALLA

Google Ujani 1 Mod 361 Google 14/09

hi Mod

Google

361

Ujani Mod, Maharashtra, India 6GM3+VMQ, Ujani Mod, Maharashtra 413520, India Lat 18.234901° Long 76.504306° 14/09/21 02:17 PM

14

GPS Map Came

GPS Map Camera

Ujani Mod, Maharashtra, India 6GM3+VMQ, Ujani Mod, Maharashtra 413520, India Lat 18.234884° Long 76.504331° 14/09/21 02:29 PM